#### Bicycle & Pedestrian Advisory Committee (BPAC)

9/14/2023 Ed Ball Building, Third Floor Conference Room #3112

Photo Credit: Barry Cotter

### About Us

The BPAC educates, supports, promotes, & advocates for the needs of pedestrians & bicyclists throughout Jacksonville



#### **Bicycle & Pedestrian Advisory Committee (BPAC)**

#### Agenda

5:30 - 5:45 PM Introductions & Adoption of Minutes

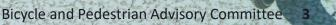
#### **Presentation: Parking Craters**

5:45 - 6:15 PM Bill Delaney, City Council Liaison for Mayor Donna Deegan, City of Jacksonville, Writer, Jaxson Magazine

#### **Presentation: Tactical Urbanism: The Memphis Experience**

- 6:15 6:45 PM Daniel Ashworth, Jr., AICP, RLA, ASLA, Planner & Senior Landscape Architect, England-Thims & Miller, Inc.
- 6:45 6:55 PM Rapid Fire Topics / Announcements
- 6:55 7:00 PM Wrap-up / Next Meeting Info


#### Adjourn






#### **PARKING CRATERS**

An Urban Vibrancy Killer



#### WHAT IS A PARKING CRATER?

- "A depression in the middle of an urban area formed by the absence of buildings."
- "A depression in the cityscape, a void where car storage has usurped land that should be devoted to buildings."
- --Angie Schmitt, Streetsblog



# High Cost of Free Parking

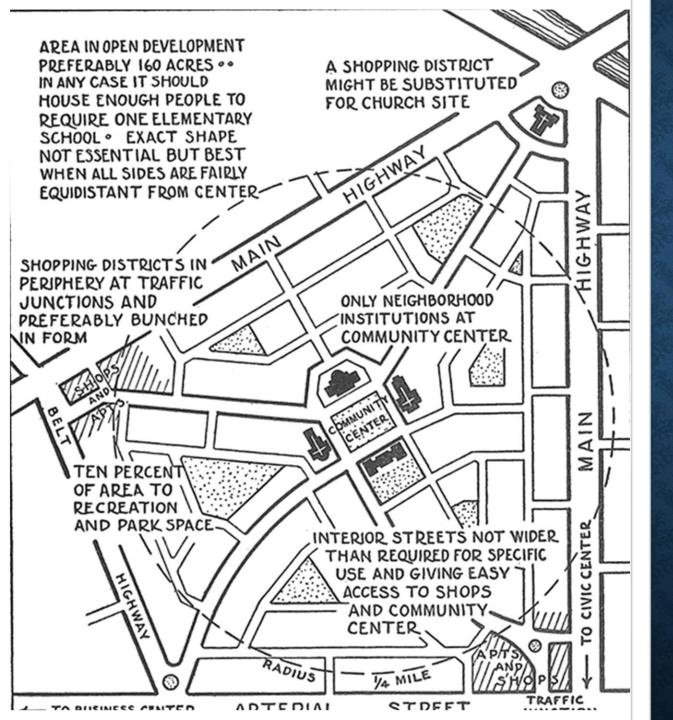
#### DONALD SHOUP

A Planners Press Book

Updated by the author

#### THE HIGH COST OF FREE PARKING

- Parking minimums and prices often based on assumption rather than data
- Often doesn't account for bike, pedestrian or transit use
- Contributes to car-centric development and urban sprawl increasing the apparent need for parking
  - "If drivers paid the full cost of their parking, it would seem too expensive, so we ask someone else to pay for it. But a city where everyone happily pays for everyone else's free parking is a fool's paradise."
    - --Donald Shoup



#### **THE WALKSHED**

- The distance most pedestrians will comfortably walk for amenities: the more amenities clustered, the more energy and vibrancy
- Common wisdom before mid-20<sup>th</sup> century, and increasingly in the 21<sup>st</sup> century
- Ideal walkshed: <sup>1</sup>/<sub>4</sub> mile, about 5 minutes
- Can be extended or shortened by built environment



#### THE PARKING MYTH: [INSERT NEIGHBORHOOD] DOESN'T HAVE ENOUGH PARKING!

#### THE REALITY:

Downtown Jax

Downtown Nashville

Downtown Miami

44,000 spaces

39,000 spaces

34,000 spaces

#### ANOTHER ISSUE: THE GODZILLA STRATEGY OF URBAN DEVELOPMENT



#### THE GODZILLA STRATEGY



- Old buildings are fundamentally inadequate for modern needs, so we're better off leveling them like a kaiju.
- It's less important to have a plan than to get rid of those gross old buildings.
- Contributed to urban renewal, Jim Crow, and aftermath
- Strategy drew criticism and largely abandoned by the 1990s.

The Glass Factory

rsoft Arena

street Brewing Co

Jacksonville Classical Academy

BROOKLYN

**Riverside Arts Market** 

Cummer Museum of Art & Gardens

VE POINTS

Greyhound Intercity Bus Terminal

Church St W

LAVILLA **Willa** M

Jetterson M

Winston Family YMCA

St Johns River Southbank Riverwalk MOSH (Museum)Of Science & History)

San Marco M

NAME AND ADDRESS

avilla School of the Arts

Johns

Central M

anding

Surface parking, other empty lots and ponds

Rou L.Parks Transit M. McDonald s W Beaver St

W 1st St

MOCA (I/ useum Of/Contemporary/Art)...

Ei1st St

ST DOWNTOWN orsyth St-E/Adams/St W Bay St

Riverplace R/

周期と見たい

Riverplace M

Hyatt Regency Jacksonville Riverfront

St Johns River

Southbank Hotel **Jacksonville Riverwalk** 

Fairgrounds lacksonville VyStar/Veterans

Mcmorial Arena

E 1st S

Old City Cemetery

E Union St

AA BankiField

Daily's Place

115

Metropolitan . Park.

St Johns River

BANK

EASTSIDE

Graybar Electric Supply

Jessie S

Surface parking, other empty lots and ponds

Riverplace /

Riverplace M

W 2nd St E 2nd St

2

E 1st St

E State St

St Johns River

50

Trange St.

ETSIST

E Union St

Phelps S

Jessie S

52

SOUTHBANK

W 1st St

DOWNEOU

NE

James Weldon Johnson Park

entral

13

San Marco M

0

River

Transit M

Adams St

W Bay St

W Forsyth St

Beaver St

52 52

Jessie St

Marshall St

Fairfield PI

SPORTS

Martin Luther

King Jr Pkwy

115

(228)

St Johns River

EASTSIDE

Phelps St

B Odessa St

Pippin St

E Union St

Dakley St

B Grant St

Albert St

6

Jessie St 🍃

115

st.W

an St

lorgan St

Acomst

W Beaver St

Harper S

T

Park SI

Post St

0J

Jeffelson

W Beaver St

**W** 

Villa M

Vega St

Church St W

95

ROOKLYN

Onited States Postal Service NAPA Auto Parts College at Jacksonville Genuine Parts Company EASTSIDE W-1st St E-1st St E 151 The Glass Factory Graybar Electric Supply Church St W Rosa L. Parks Transit M Old City Cemetery McDonald s Lavilla School of the Arts Greyhound Intercity rsoft Arena **Bus Terminal** E.Union St m LAVILLA onroe St. MOCA (Museum James Weldon street Brewing Co Of Contemporary Art) .... 6 Lavilla M Adams St DOWNTOWN Jefferson M **Jacksonville** Fairgrounds orsyth St Central N

Jacksonville Classical Academy

BROOKLYN

Winston Family YMCA

St Johns River Southbank Riverwalk 🤤 MOSH (Museum)Of Science & History)

The Landing Pa

Riverside Arts Market

Cummer Museum of Art & Gardens Baptist Medical Center Jacksonville

Undeveloped parks

Riverplace B/L

St Johns River

Hyatt Regency Jacksonville Riverfront

Southbank Hotel **Jacksonville Riverwalk** 1.81.12

SOUTHBANK

VyStar Veterans Memorial Arena

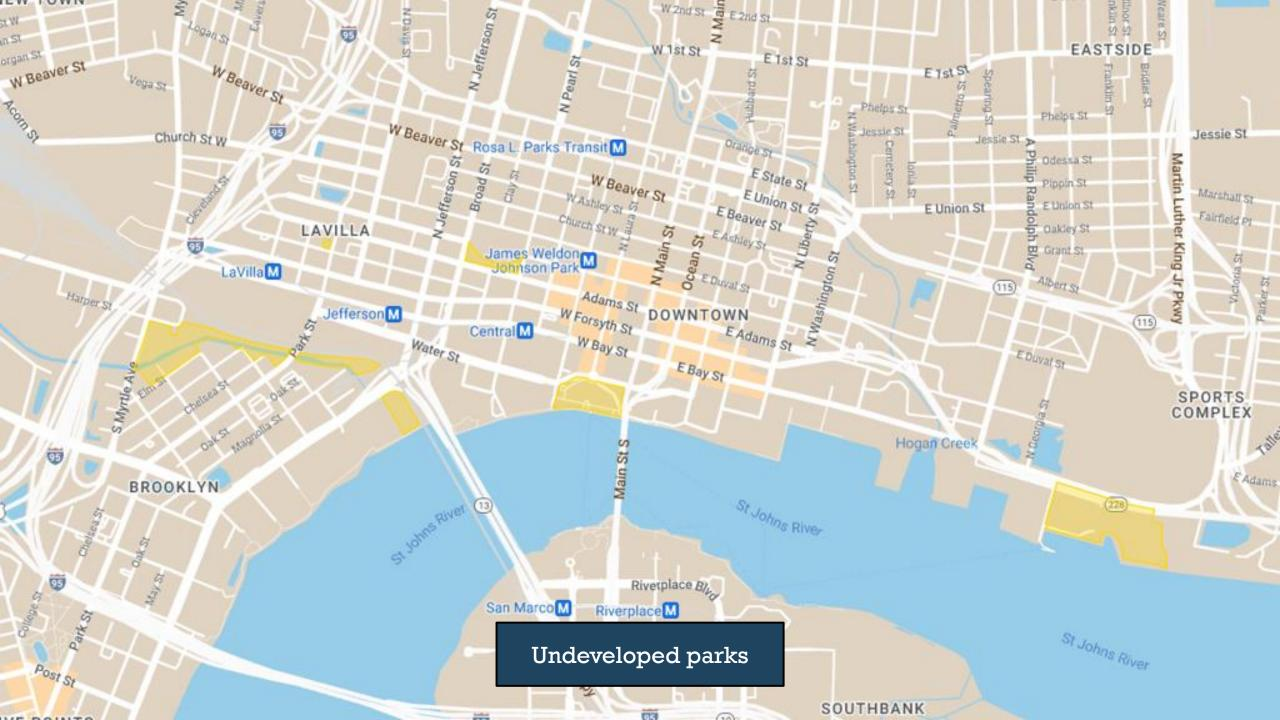
Metror

TIAA BankField

**Daily's Place** 

St Johns River

Jessie St



United States College at Jacksonville ostal Service W 1st St Eilst St The Glass Factory Church St W Rosa L. Parks Transit M Old City Cemetery McDonald's; 

rsoft Arena

street Brewing Co

Jacksonville Classical Academy

BROOKLYN

Greyhound Intercity

Bus Terminal

LaVilla

Winston Family YMCA

Bar Center .

**Jefferson** M

LAVILLA

St Johns River Southbank Riverwalk

Johnse

Central M

The Landing Par

MOSH (Museum)Of Science & History)

**Riverside Arts Market** 

Cummer Museum of Art & Gardens

VE POINTS

Parking garages Blue= some retail; Green= no retail

Riverplace B/

95

W Bay St

MOCA (Museum Of/Contemporary Art)....

dams/St

St Johns River

Southbank Hotel

Ins St DOWNTOWN

Jacksonville Fairgrounds

E Union St

VyStar Veterans 📻 Memorial Arena Hyatt Regency Jacksonville Riverfront

TIAA Bank Field

**Daily's Place** 

NAPA Auto Parts

Graybar Electric Supply

Jessie St

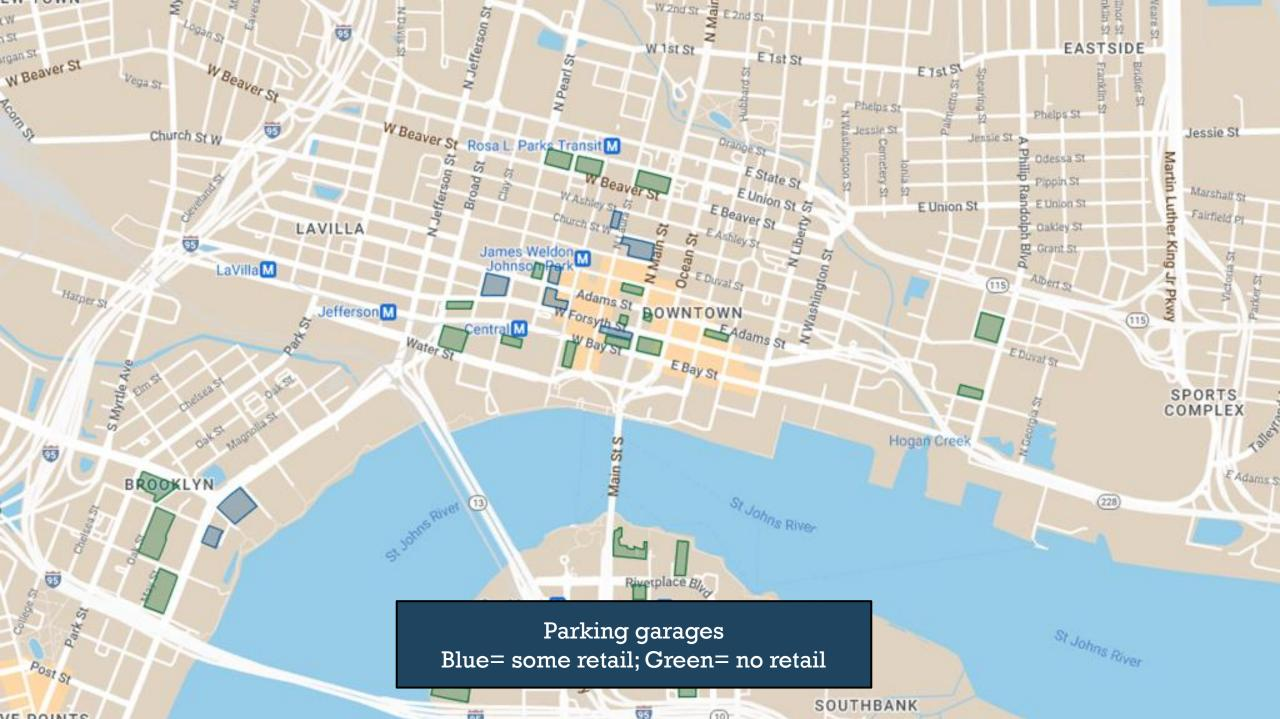
Genuine Parts Company EASTSIDE-

Metropolitan. Park,

St Johns River

SOUTHBANK

liverwalk



VE DOINTS

.....

101111

PostaliService College at Jacksonville INAPA Auto Parts Genuine Parts Company W 1st St Eilst St EASTSIDE E-1st St The Glass Factory Graybar Electric Supply Church St W Jessie S Rocall Parks Transit M Old City Cemetery McDonald s. Lavilla School of the Arts W Beaver St Greyhound Intercity rsoft Arena Bus Terminal E Union St .... AVILLA MOCA (Vuseum James Weldon street Brewing Co Of Contemporary Art) .... Ċ, LaVIIIa M STDOWNTOWN Jette son M Laigrounds Jacksonville Orsyth St 115 entra W Bay St gamsiSt VyStanVeterans Mcmoilal Atena Jacksonville/// Classical/Academy/ Hyait Regency ne Landing Jacksonville Riveriront AA Bank Field Daily's Place BROOKLYN Winston Family YMCA -St Johns River St Johns River Metropolitar Southbank Riverwalk 🤗 ET MOSH (Museum) Of Science & History) Riverplace R/, Southbank Hotel San MarcolM lacksonville Riverwalk

**Riverside Arts Market** 

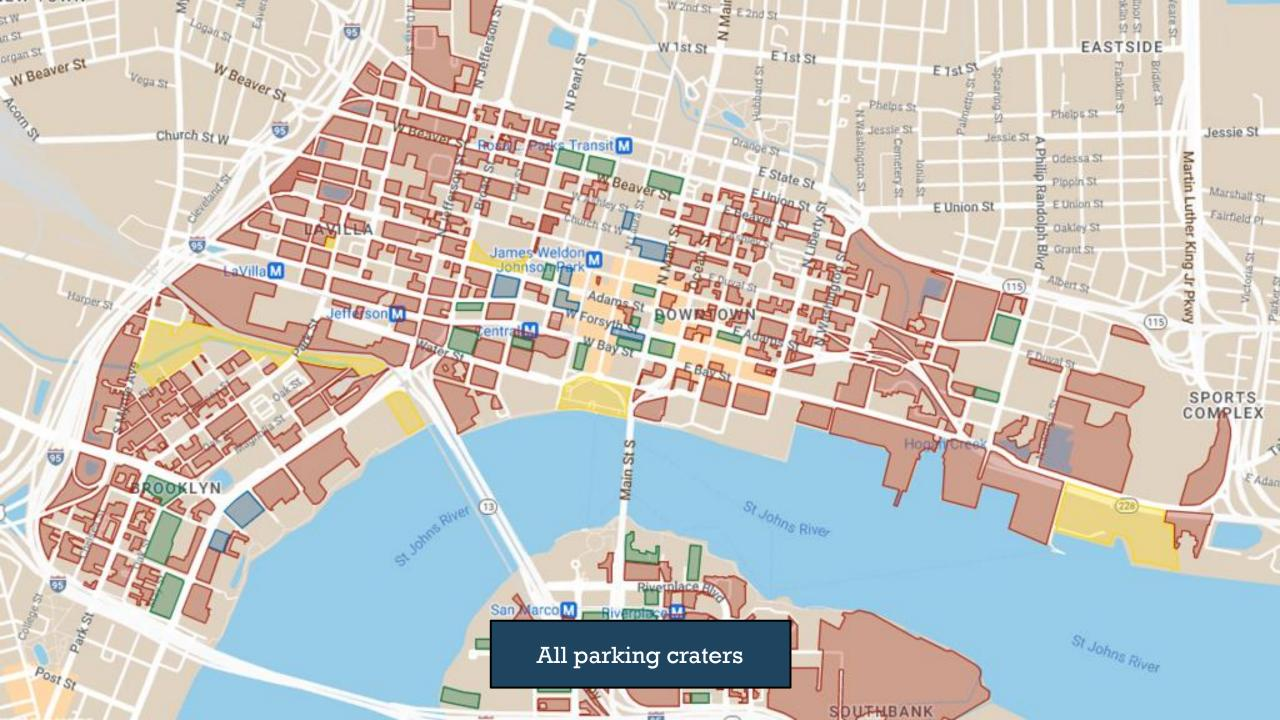
Cummer Museum of Art & Gardens

**Baptist Medica** Center Jacksonville

All parking craters

SOUTHBANK

St Johns River






#### SOLUTIONS: INFILL THE EASY WAY

- The "Three C's": Clustering complementing uses in a compact setting
- Prioritize key areas/streets: Bay, Broad, Park, APR Boulevard
- Implement complete streets: bike/ped infrastructure; two-waying; retail improvements



# TACTICAL URBANISMThe Memphis Experience

JACKSONVILLE BPAC | 9 - 14 - 2023





Karl Jilg Swedish Road Administration







## A NOW Face for an DI Broad

November 19 & 20 | Broad Avenue Arts District

New Face for an Old Broad

2010





Images courtesy of John Paul Shaffer



2014 MEMFix Medical District

#### WHAT IS A QUICK-BUILD PROJECT?



#### **TACTICAL URBANISM: THE SPECTRUM OF CHANGE**



UPTOWN

# MEDICAL DISTRICT PHASE 1 DOWNTOWN

MEMPHIS

# 7 INTERSECTIONS


SOUTH MAIN



MEDICAL DISTRICT

PEABODY VANCE

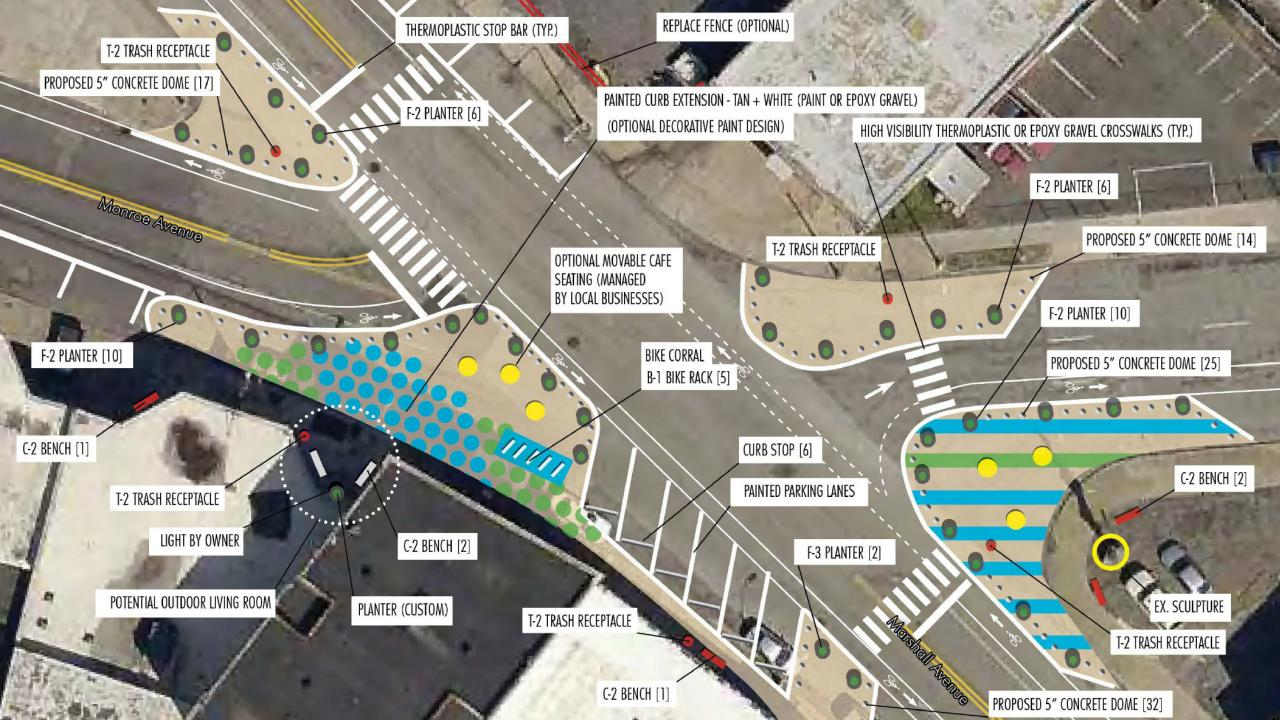
SOUTH MEMPHIS

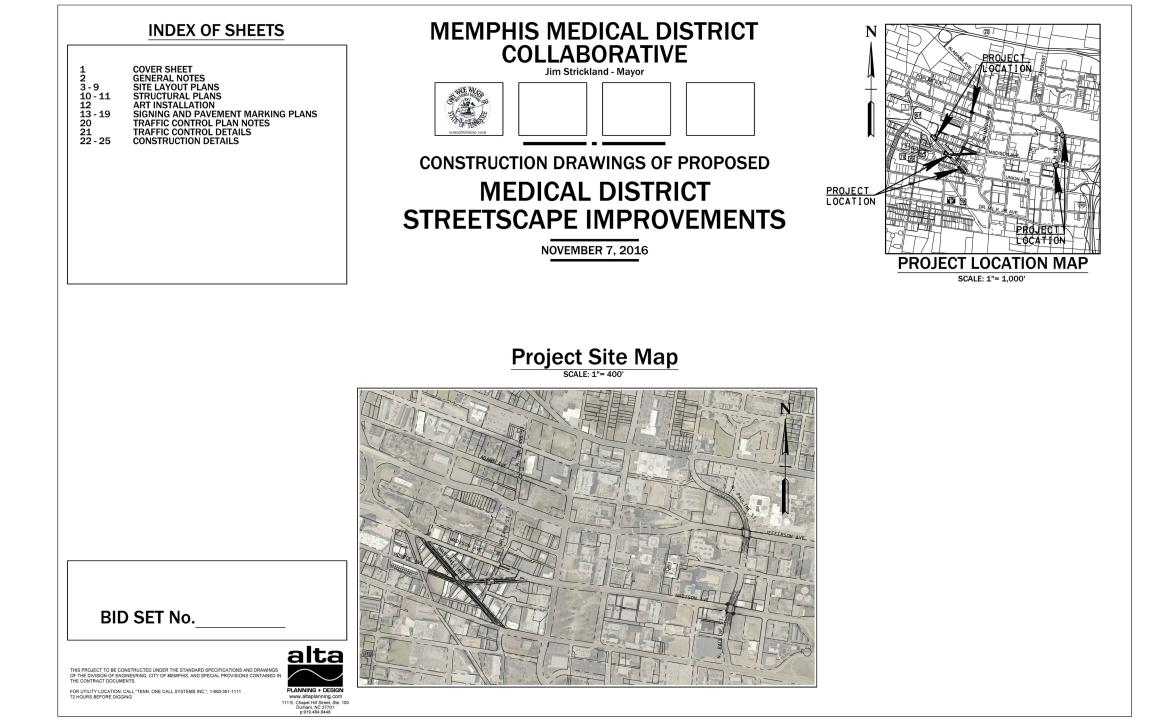




MEMPHIS MEDICAL DISTRICT STREETSCAPES

Memphis Medical District Collaborative • Memphis, Tennessee





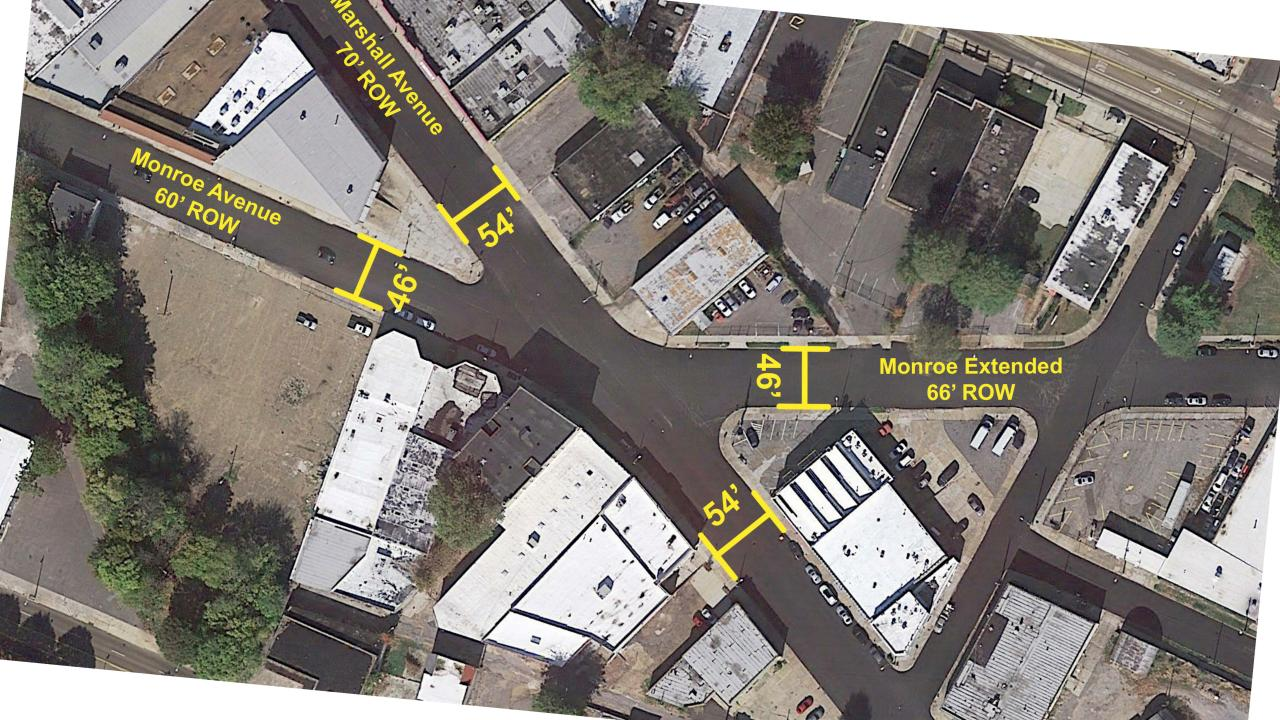








Image courtesy of Chris Porter Downtown Memphis Commission

The T

100

, ch





UPTOWN

THE

EDGE

## MANASSAS STREET CORRIDOR DOWNTOWN

WIN SUSSERVER

MEMPHIS

SOUTH

MAIN

.75 MILE LENGTH MEDICAL DISTRICT

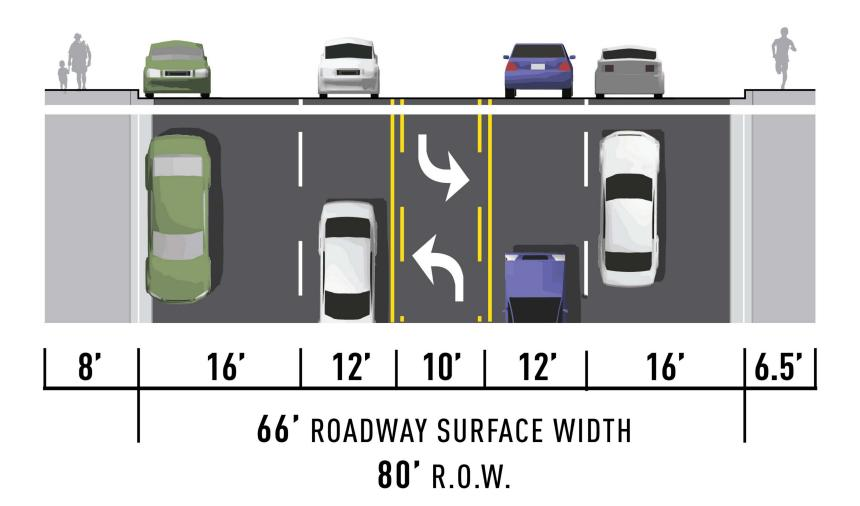
PEABODY VANCE

SOUTH MEMPHIS



## MANASSAS STREET EXISTING

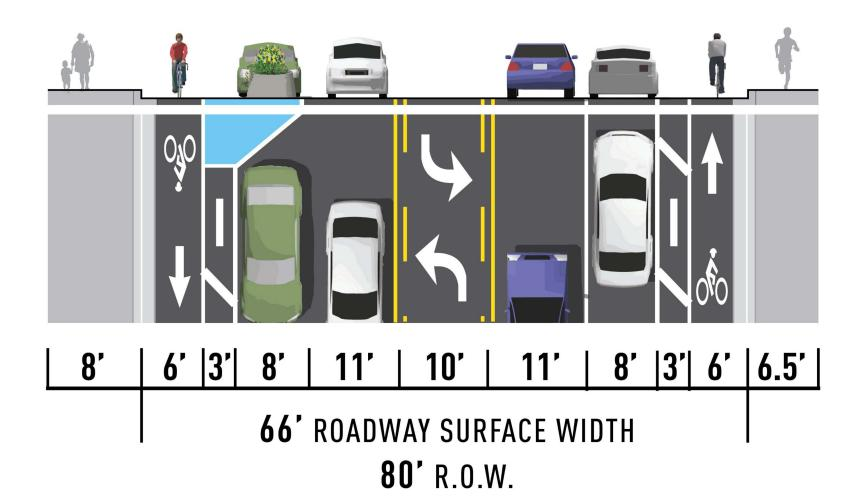




EAST

## MANASSAS STREET NEW DESIGN





EAST

#### Federal Highway Administration SEPARATED BIKE LANE **PLANNING AND DESIGN GUIDE**

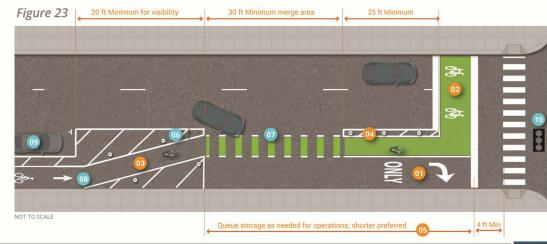


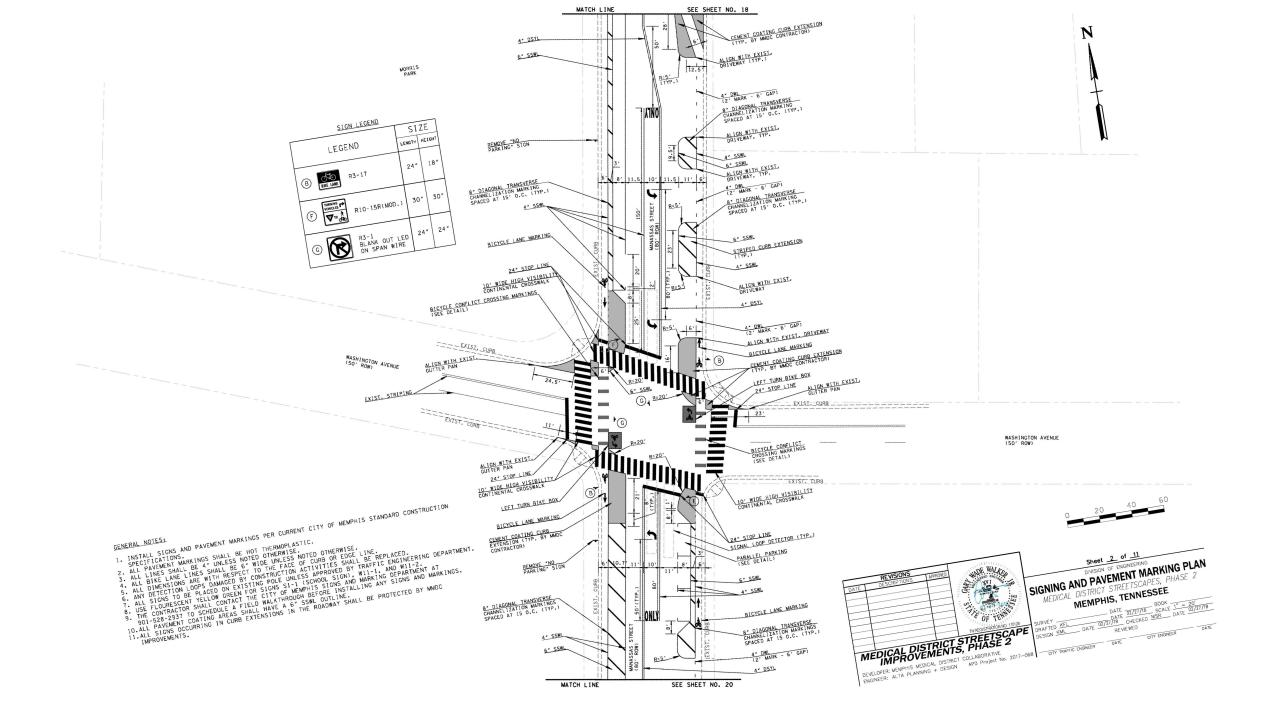
#### TURNING MOVEMENTS

Lateral Shift A lateral shift moves cyclists to the left of the motor vehicle right turn lane before vehicles can move right. This places the responsibility for yielding clearly on drivers turning right, and brings bicyclists into a highly visible position. In the lateral shift configuration, like the mixing zone (see page 107), potential conflicts between right-turning vehicles and through bicyclists occur before the intersection. A lateral shift treatment is effective for intersections where a separate bicycle signal and signal phasing is not feasible, because bicyclists can proceed in the same signal phase as through and right-turning vehicles.

- Provide minimum queue storage length for automobiles needed for operations, depending on right-turn volumes and signal cycle length.
- 02 For further guidance on bike boxes, see page 122.
- 03 Shift bike lane closer to motorized traffic prior to weave area so motorists and bicyclists can see each other better.
- 04 For further guidance on buffer selection and installation, see page 83.
- Shorter queue storage lengths are preferred because it allows for a longer distance of midblock separation relative to the intersection and slows motor vehicle speeds.
- Include BEGIN RIGHT TURN LANE YIELD TO BIKES (MUTCD R4-4) at end of parking restrictions.

- The weave area should be short to force vehicles to make slow and deliberate turning movements into the right turn lane.
- A variety of pavement marking treatments can be used to improve visibility of the separated bike lane and reinforce the expected bicyclist behaviors. For further guidance on paint and striping in conflict areas, see page 114.
- For further guidance on typical signs and markings for separated bike lanes, see page 127.
- Guidance for parking space markings can be found in MUTCD(2009) Section 3B.19.
- 10) For further signal guidance, see page 115.



















UPTOWN

THE

EDGE

## DR. MLK AVENUE CORRIDOR

DOWNTOWN MEMPHIS

SOUTH

MAIN

1.45 MILE LENGTH MEDICAL DISTRICT

PEABODY VANCE

SOUTH MEMPHIS





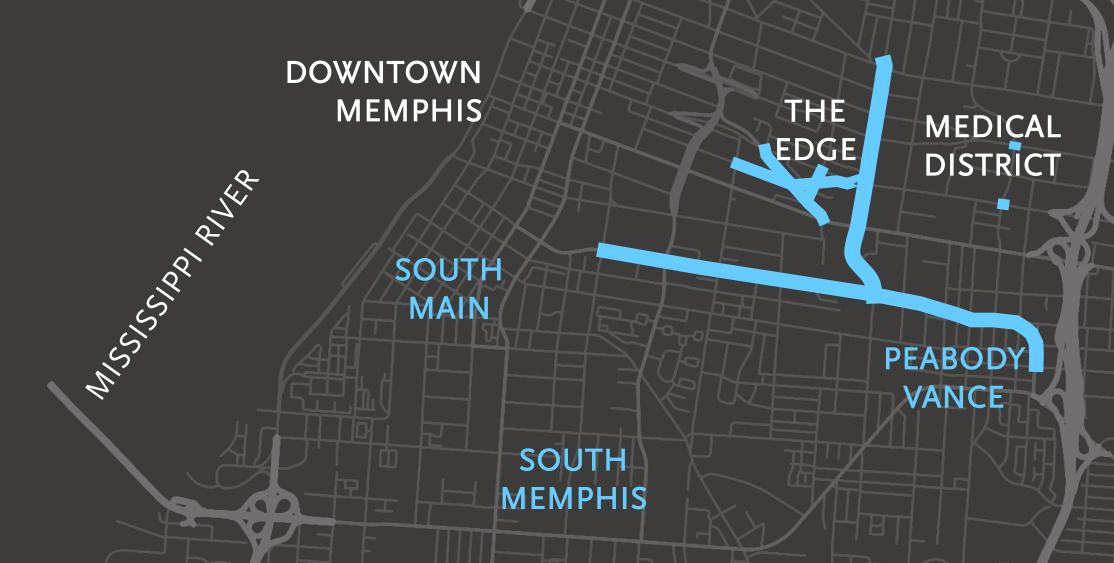






UPTOWN

# STATUS IN 2020





### DANIEL ASHWORTH, JR. PLA, ASLA, AICP SENIOR LANDSCAPE ARCHITECT | ENGLAND-THIMS & MILLER ASHWORTHD@ETMINC.COM

# **THANK YOU!**

### PARK(ing) day: San Marco Square Friday Sept. 15, 10am – 4pm

PARK(ing) day is an annual, international event where parking spaces are converted into temporary public parks (parklets) by residents, advocates, planners, & designers

Invented in 2005 by a design firm in San Francisco to demonstrate temporary urban design improvements

Parklets will be on 3 adjacent streets in San Marco: Atlantic Blvd (between Hendricks Ave, and San Marco Place) & Balice Place (between Atlantic Blvd & San Marco Blvd) & Balice Place (San Marco Blvd & Alford Place)







### Lem Turner over the Trout River Bridge Virtual Public Hearing

#### Virtually or by Phone: Tuesday, October 3, 2023

Open House: 5:30-6:00 pm

Presentation & Public Comment Period: 6:00 pm

& In-Person: Thursday, October 5, 2023

Open House: 4:30-6:30 p.m.

Presentation & Public Comment Period: 6:30 pm

#### Location:

Florida State College at Jacksonville (FSCJ) North Campus Multipurpose Room (Building A, Room A236) 4501 Capper Road, Jacksonville 32218

#### **PROJECT WEBSITE:** nflroads.com/troutriver

**REGISTER:** attendee.gotowebinar.com/register/2424258645416408667

